

IMPROVEMENT SURVEY PLAT

OF LOT 8, MOON HILL MEADOWS SUBDIVISION FILING NO. 1, LOCATED IN THE NE 1/4 OF SECTION 20, TOWNSHIP 8 NORTH, RANGE 85 WEST OF THE 6TH P.M., ROUTT COUNTY, COLORADO

NOTES:

1) AN IMPROVEMENT SURVEY PLAT OF LOT 8, MOON HILL MEADOWS SUBDIVISION ACCORDING THE TO FINAL PLAT RECORDED MAY 12, 1971 UNDER RECEPTION NO. 227487 AT FILE NO. 7011

2) FIELD SURVEYING COMPLETED JUNE 6, 2024.


3) FOR ALL INFORMATION REGARDING EASEMENTS, RIGHTS—OF—WAY, OR TITLE OF RECORD, FOUR POINTS SURVEYING AND ENGINEERING, INC. RELIED UPON THE FINAL PLAT OF MOON HILL MEADOWS SUBDIVISION.

4) LOCATES FOR UTILITIES WERE NOT REQUESTED OR OBTAINED BY FOUR POINTS SURVEYING AND ENGINEERING, INC. IN CONJUNCTION WITH THIS SURVEY. UTILITY LOCATES SHOULD BE OBTAINED PRIOR TO PERFORMING ANY WORK IN THE REFERENCED AREA.

5) PROPERTY CORNERS FOUND AND SET AS SHOWN HEREON.

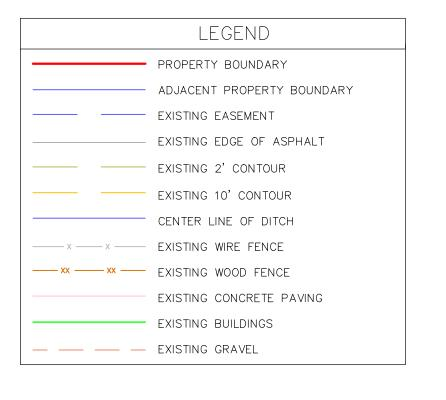
SURVEYOR'S CERTIFICATE

I, WALTER N. MAGILL, BEING A DULY REGISTERED LAND SURVEYOR IN THE STATE OF COLORADO, DO HEREBY CERTIFY THAT THE SURVEY (I) WAS PERFORMED BY ME OR UNDER MY DIRECT SUPERVISION, (II) HAS BEEN PREPARED IN COMPLIANCE WITH APPLICABLE LAWS OF THE STATE OF COLORADO AT THE TIME OF THIS SURVEY (III) IS ACCURATE TO THE BEST OF MY KNOWLEDGE.




| Curve Table | | | | | |
|-------------|--------|--------|-------|-----------------|--------------|
| Curve # | Length | Radius | Delta | Chord Direction | Chord Length |
| C2 | 123.00 | 78.40 | 89.89 | N31° 31′ 05″W | 110.77 |
| C1 | 165.10 | 100.70 | 93.94 | S34° 41′ 26″W | 147.22 |


| | Line | Table |
|--------|--------|---------------|
| Line # | Length | Direction |
| L1 | 39.00 | S62° 21′ 24″E |
| L2 | 16.50 | S27° 38′ 36″W |
| L3 | 10.60 | N62° 21′ 24″W |
| L4 | 21.30 | S27° 38′ 36″W |
| L5 | 2.00 | N62° 21′ 24″W |
| L6 | 11.70 | S27° 38′ 36″W |
| L7 | 25.00 | N62°21′24″W |
| L8 | 14.20 | S27° 38′ 36″W |
| L9 | 21.70 | N62°21′24″W |
| L10 | 26.40 | N27° 38′ 36″E |
| L11 | 11.40 | S62°21′24″E |
| L12 | 26.40 | N27° 38′ 36″E |
| L13 | 8.75 | S62° 21′ 24″E |
| L14 | 10.90 | N28° 25′ 54″E |







50115 MOON HILL DRIVE STEAMBOAT SPRINGS, CO 804



MPROVEMENT SURVEY PLAT

IMPR

SHEET#

1